4.3.1 Seminar Halls of the University




F8Q4+8VG, Basant Vihar Colony, Chandra Shekhar Azad University of Agriculture and, Nawabganj, Kanpur, Uttar Pradesh 208002, India

Latitude 26.4885528° Longitude 80.30742095°

Local 12:24:23 PM GMT 06:54:23 AM Altitude 71.07 meters Wednesday, 15-09-2021

Genetics & Plant Breeding



CHANDRA SHEKHAR AZAD UNIVERSITIES KANPUR, Sarvodaya Nagar, Kanpur, Uttar Pradesh 208002, India


Latitude 26.48750522°

Longitude 80.30815732°

Local 04:41:33 PM GMT 11:11:33 AM

Altitude 84.02 meters Tuesday, 14-09-2021

CROP PHYSIOLOGY (4)



Room Number 1-161, HBTU, Main Building, HBIT East Campus, Nawabganj, Kanpur, Uttar Pradesh 208002, India

Latitude 26.4928635° Longitude 80.3082531°

Local 10:42:36 AM GMT 05:12:36 AM Altitude 0 meters Wednesday, 15-09-2021

Horticulture



F8R4+RC6, Chandra Shekhar Azad University of Agriculture and, Nawabganj, Kanpur, Uttar Pradesh 208002, India

Latitude 26.49209441° Longitude 80.30603081°

Local 11:25:28 AM GMT 05:55:28 AM Altitude -5.94 meters Wednesday, 15-09-2021

Economics



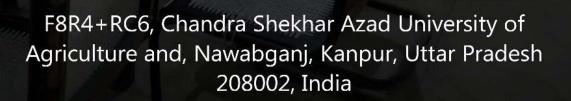
Kanpur,, Chandra Shekhar Azad University of Agriculture and, Nawabganj, Kanpur, Uttar Pradesh 208002, India

Latitude 26.4868802°

Longitude 80.3061637°

Local 11:53:18 AM GMT 06:23:18 AM Altitude 0 meters Wednesday, 15-09-2021

Dairy



Latitude 26.4921509° Longitude 80.30607°

Local 11:18:50 AM GMT 05:48:50 AM Altitude 64.7 meters Wednesday, 15-09-2021

GPS Map

Camera Lite



ICT Lab of the Univeristy



Unnamed Road, Chandra Shekhar Azad University of Agriculture and, Nawabganj, Kanpur, Uttar Pradesh 208002, India

Latitude 26.491202° Longitude 80.3070307°

Local 02:31:21 PM GMT 09:01:21 AM Altitude 65 meters Friday, 08-10-2021

Unnamed Road, Chandra Shekhar Azad University of Agriculture and, Nawabganj, Kanpur, Uttar Pradesh 208002, India

Latitude 26.49117143° Longitude 80.30700962°

Local 02:31:39 PM GMT 09:01:39 AM Altitude 60.99 meters Friday, 08-10-2021

GPS Map

Camera Lite