## 4.1.2 Cultural Programme












Yoga, Physical Fitness, Health and Hygiene Awareness Programme



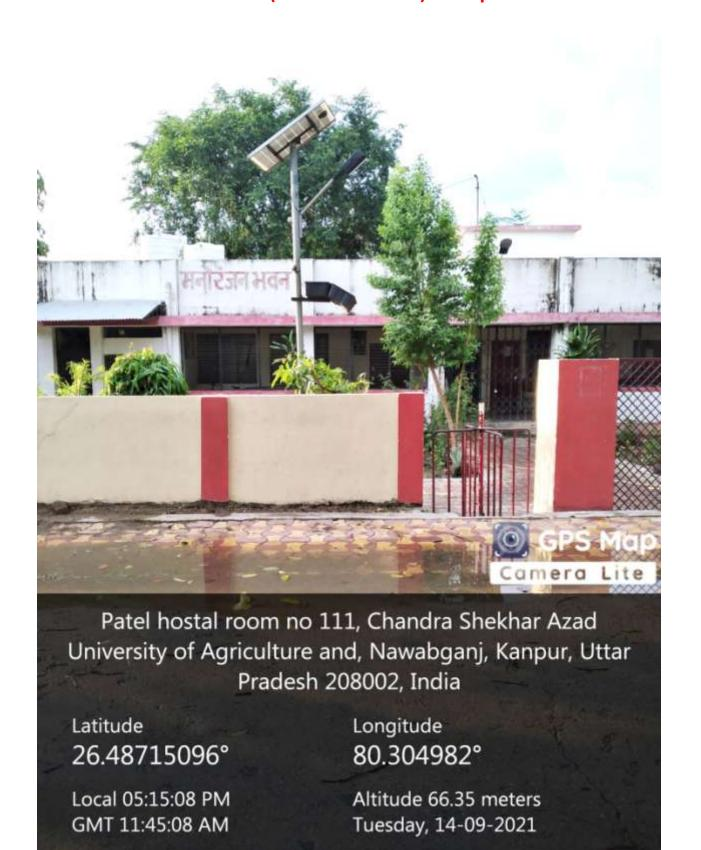








## **Games (Indoor Out door) and Sports**






F8P3+VV8, Chandra Shekhar Azad University of Agriculture and, Nawabganj, Kanpur, Uttar Pradesh 208002, India

Latitude 26.48734686°

Local 02:56:59 PM GMT 09:26:59 AM Longitude 80.30484594°

Altitude 68.07 meters Friday, 08-10-2021



F8P3+VV8, Chandra Shekhar Azad University of Agriculture and, Nawabganj, Kanpur, Uttar Pradesh 208002, India

Latitude 26.48732641°

Local 02:57:32 PM GMT 09:27:32 AM Longitude 80.30489468°

Altitude 68.48 meters Friday, 08-10-2021

## **Games**




























## **Auditorium**




Unnamed Road, Chandra Shekhar Azad University of Agriculture and, Nawabganj, Kanpur, Uttar Pradesh 208002, India

Latitude 26.49123333°

Local 02:30:55 PM GMT 09:00:55 AM Longitude 80.30647301°

Altitude 79.71 meters Tuesday, 05-10-2021



Unnamed Road, Chandra Shekhar Azad University of Agriculture and, Nawabganj, Kanpur, Uttar Pradesh 208002, India

Latitude 26.4912795°

Local 02:33:42 PM GMT 09:03:42 AM Longitude 80.30628302°

Altitude 73.22 meters Tuesday, 05-10-2021

